


120°



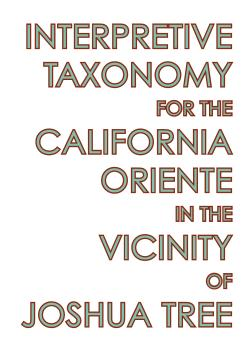
225°



Three Aspects of Skull Rock

Below: The Formation Behind

Skull Rock







SAND GLACIERS

These unusual features are the result of prevailing winds transporting decomposed rock to the windward escarpment of the Sheephole Mountains at the far eastern end of the Morongo Valley. The formations advance imperceptively up the mountain slopes.



BATH

This naturally occuring ogsis is one of only a few in the region. It has recently been colonized by the Northwesternmost known population of Africanized Honeybees



DAIRY QUEEN WALL

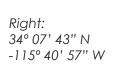
Left: 836 **Frosty Cone 5.7** The Site of an Accident







North Africa In the Nineteenth Century



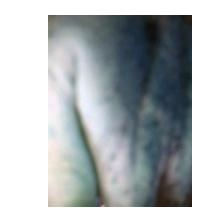
Various, Ground holes Depressions Mounds Elevated Holes **Modified Shelters**



Nomenclature Progression:



Seam




Crack

Off-Width



Chimney





The Distribution of Oases



THE UNINTENTIONAL FIELD: 'The Ox' **ACCIDENT** THE INTENTIONAL FIELD: CORRUPTION: A Truffle? All the Gear Required to Climb "Frosty Cone" 5.7 MAINTENANCE

Climber's Chaulk Marks Indicating:



Crater (Tarantula)



The Celestial River (a Nasal Drip)



